Industry and Employment - LRPC Area 4

| | - | | | | |
|---|---------------|----------------------------|-------------------------|---------------------------------|-------------|
| Industry Name | ▼ LRPC Area 4 | Counties Belknap County | States New Hampshire | Entire Country United States | |
| Health Care & Social Assistance | 17% | 16% | 16% | 15% | Employ |
| Retail Trade | 13% | 13% | 11% | 10% | |
| Manufacturing | 11% | 11% | 14% | 11% | |
| Construction | 10% | 10% | 8% | 7% | - |
| Educational Services | 10% | 10% | 10% | 10% | 649 |
| Professional/Scientific/Tech Services | 6% | 6% | 8% | 8% | White C |
| Admin, Support, Waste Management Services | 5% | 4% | 4% | 4% | |
| Accommodation & Food Services | 5% | 5% | 4% | 6% | • . |
| Other Services (excl Public Administration) | 5% | 5% | 4% | 5% | |
| Public Administration | 5% | 5% | 4% | 5% | |
| Finance & Insurance | 4% | 4% | 5% | 5% | 22% |
| Transportation & Warehousing | 3% | 2% | 3% | 5% | Blue Collar |
| Real Estate | 2% | 3% | 2% | 2% | Dide Collar |
| Agriculture, Forestry, Fishing, Hunting | 1% | 1% | 1% | 1% | |
| Wholesale Trade | 1% | 1% | 2% | 3% | |
| Information | 1% | 1% | 2% | 2% | 16.1 |
| Arts, Entertainment & Recreation | 1% | 1% | 1% | 2% | |
| Mining, Quarrying, Oil & Gas Extraction | 0% | 0% | 0% | 1% | Unemplo |
| Utilities | 0% | 0% | 1% | 1% | Rat |
| Management of Companies/Enterprises | 0% | 0% | 0% | 0% | Rat |
| | | | | | |









Businesses



Total Businesses

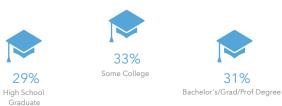


21,436

Total Employees



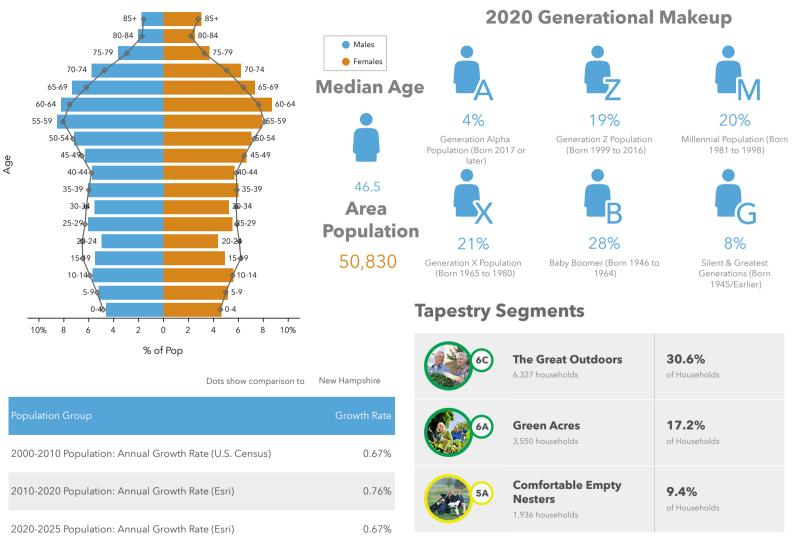
Educational Attainment



Source: This infographic contains data provided by Esri, Esri and Infogroup, U.S. Census, American Community Survey (ACS), Esri and Bureau of Labor Statistics. The vintage of the data is 2010, 2020, 2025, 2014-2018.

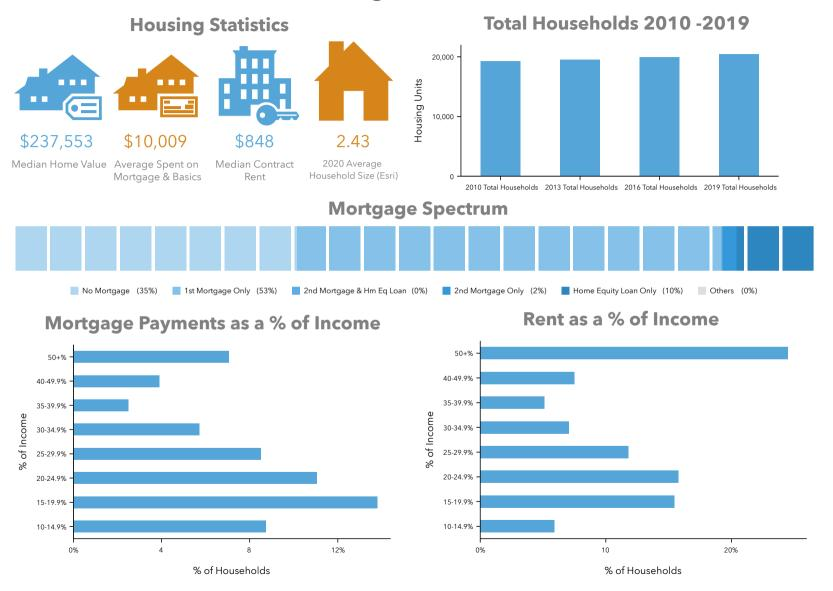
Population and Age - LRPC Area 4

Age Pyramid



Source: This infographic contains data provided by Esri, Esri and Infogroup, U.S. Census, American Community Survey (ACS), Esri and Bureau of Labor Statistics. The vintage of the data is 2010, 2020, 2025, 2014-2018.

Housing - LRPC Area 4



Source: This infographic contains data provided by Esri, Esri and Infogroup, U.S. Census, American Community Survey (ACS), Esri and Bureau of Labor Statistics. The vintage of the data is 2010, 2020, 2025, 2014-2018.

Income - LRPC Area 4

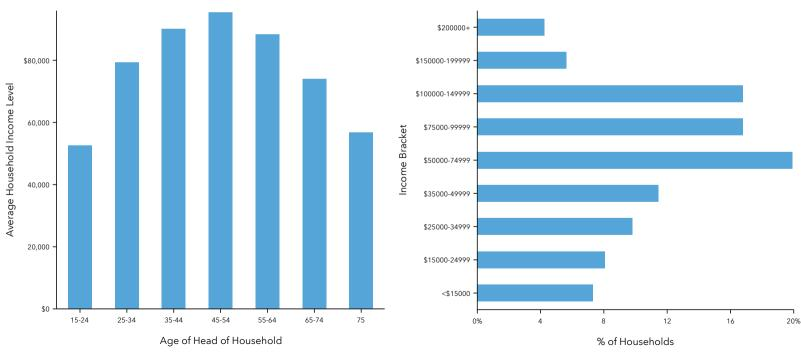


Median Net Worth

| Income Statistics | LRPC Area 4 | Counties | States | Entire Country |
|-------------------------------|-------------|----------------|---------------|----------------|
| | | Belknap County | New Hampshire | United States |
| 2020 Per Capita Income | \$33,124 | \$33,374 | \$39,400 | \$34,136 |
| 2020 Median Household Income | \$64,500 | \$63,522 | \$75,181 | \$62,203 |
| 2020 Average Household Income | \$81,317 | \$81,469 | \$98,779 | \$90,054 |

2020 Income by Age

Average Net Worth



2020 Household Income